


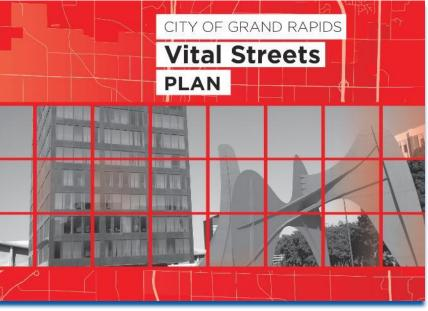
Stormwater

- Stakeholder Group
- Master Plan
- Capital Improvement and Asset Management Plan

Streets

- Sustainable Streets
 Task Force
- Vital Streets Plan

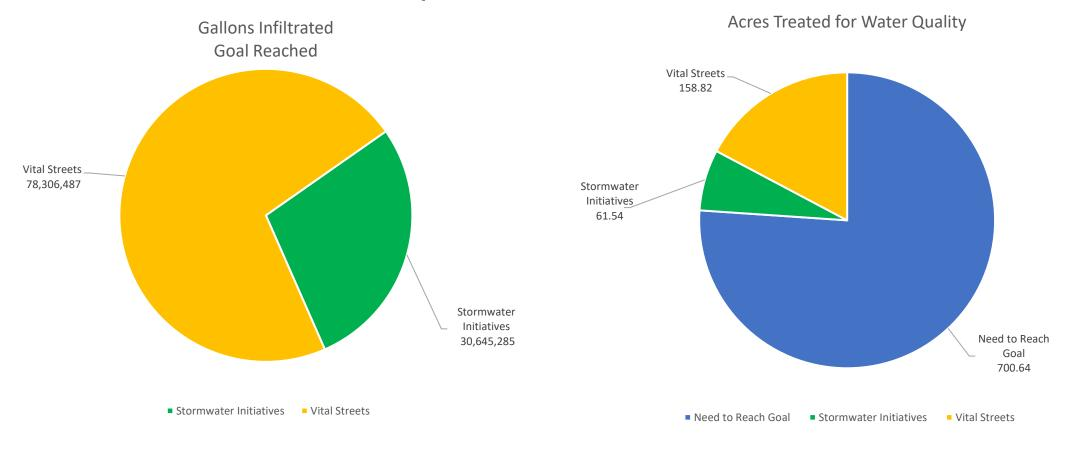




Stormwater Investments – Vital Streets



Vital Streets = Complete Streets + Green Infrastructure



Making Room in the Right of Way





Leaching Catch Basin




Pedestrian Refuge

Curb Extension /
Bulb Out

Riverside Park Porous Cycle Track





Metrics

- 2.1 Miles
- 132,000 gal/yr inf


Highlights

- Bike Connector
- MinimizesPuddles/Ice



Kalamazoo Avenue Bioswales





Highlights

- Community Engagement
- Non-native plants




2.6M gal/yr inf



Michigan Street Highlights






Highlights

 Partnership with Spectrum, DDA, Smart Zone, Vital Streets, and ESD

Metrics

- Estimated 300,000
 Gallons of Infiltration per Year
- First Flush
 Treatment for 0.46
 Acres



Atlas Avenue

CITY OF GRAND Services Department

Highlights

- Neighborhood Involvement / Embracement
- Reduced Flooding
- Aesthetics
- Traffic Calming





Metrics

448,846 gal/yr inf

Funding Gaps



- StormwaterUtilities
- Loans vs.Grants

